Appendix B5 Landscaping General Arrangement





BUSCONNECTS DUBLIN CORE BUS CORRIDORS INFRASTRUCTURE WO


DRAWING SERIES NUMBER(S)

BCIDB-JAC-ENV_IX-0007_XX_00-DR-LL-0001 BCIDB-JAC-ENV_KP-0007_XX_00-DR-LL-0001 BCIDB-JAC-ENV_LA-0007_XX_00-DR-LR-0003 to 0028

Future

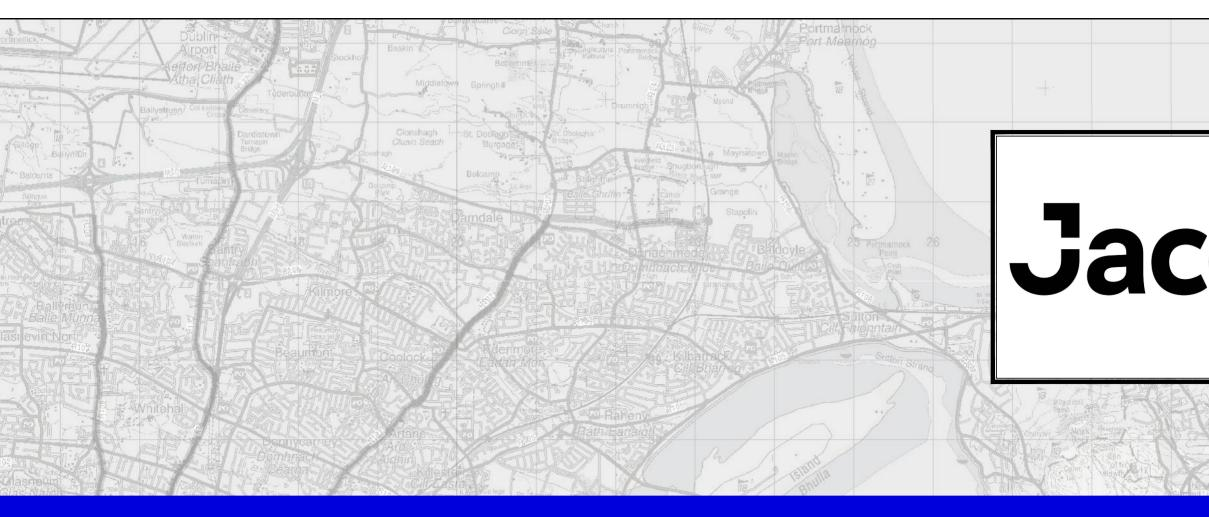
elevations are in metres and relate to OSi Geoid Model

(OSGM15) Malin Head. All Co-ordinates are in Irish



Recipients should not rely on this information. Any liabilities

are hereby expressly disclaimed.





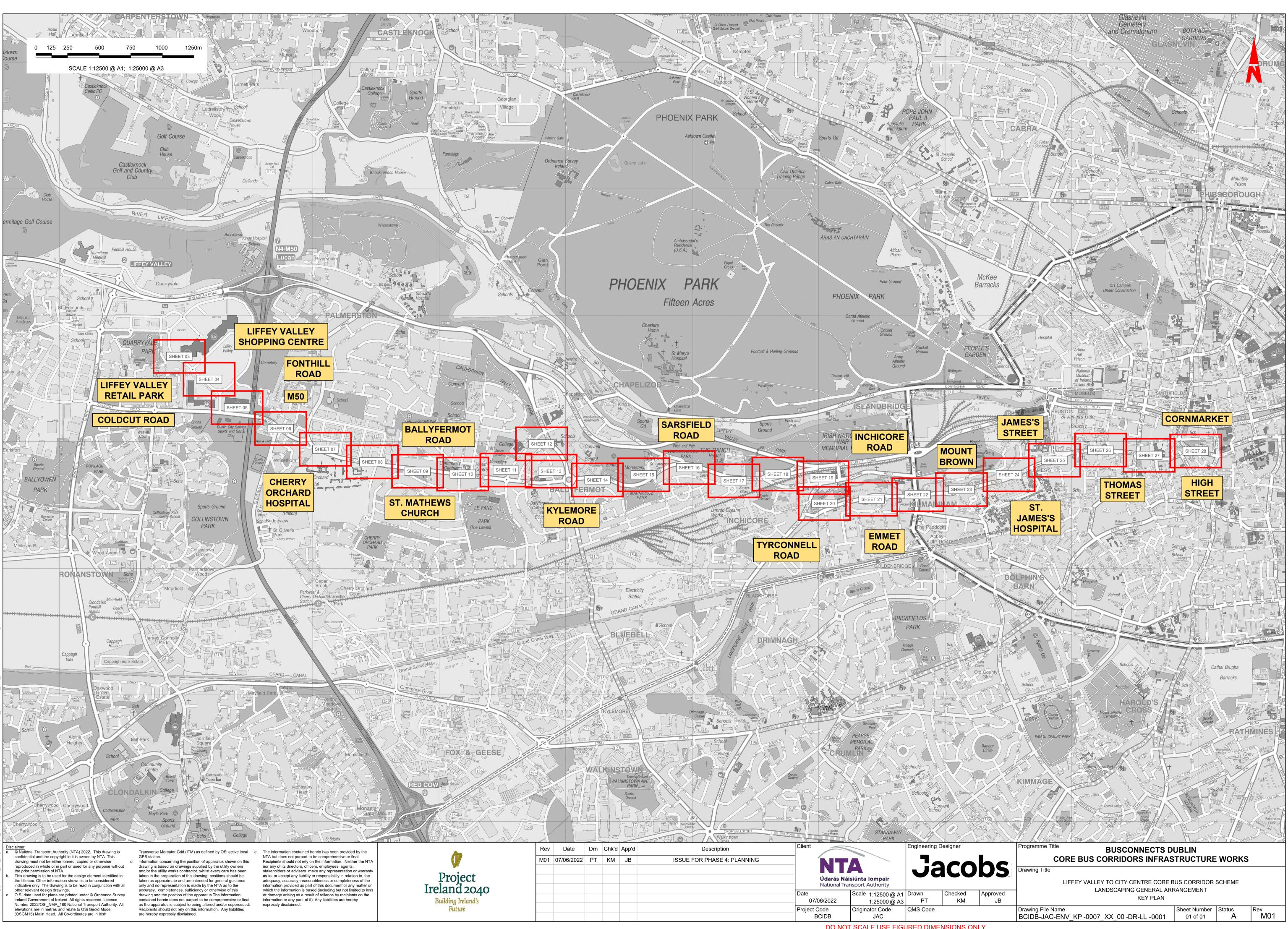
LANDSCAPING GENERAL ARRANGEMENT

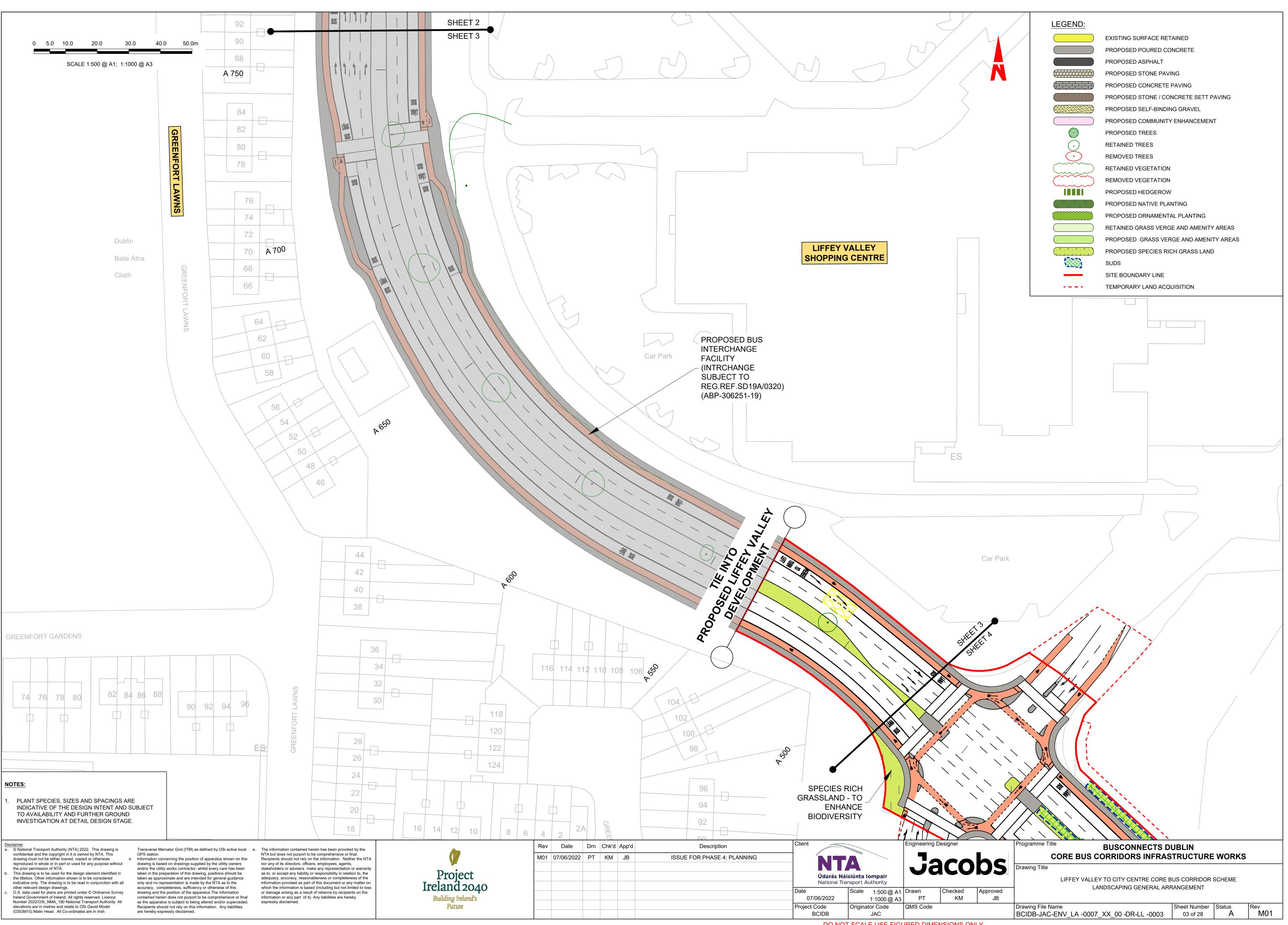
DRAWING SERIES DESCRIPTION

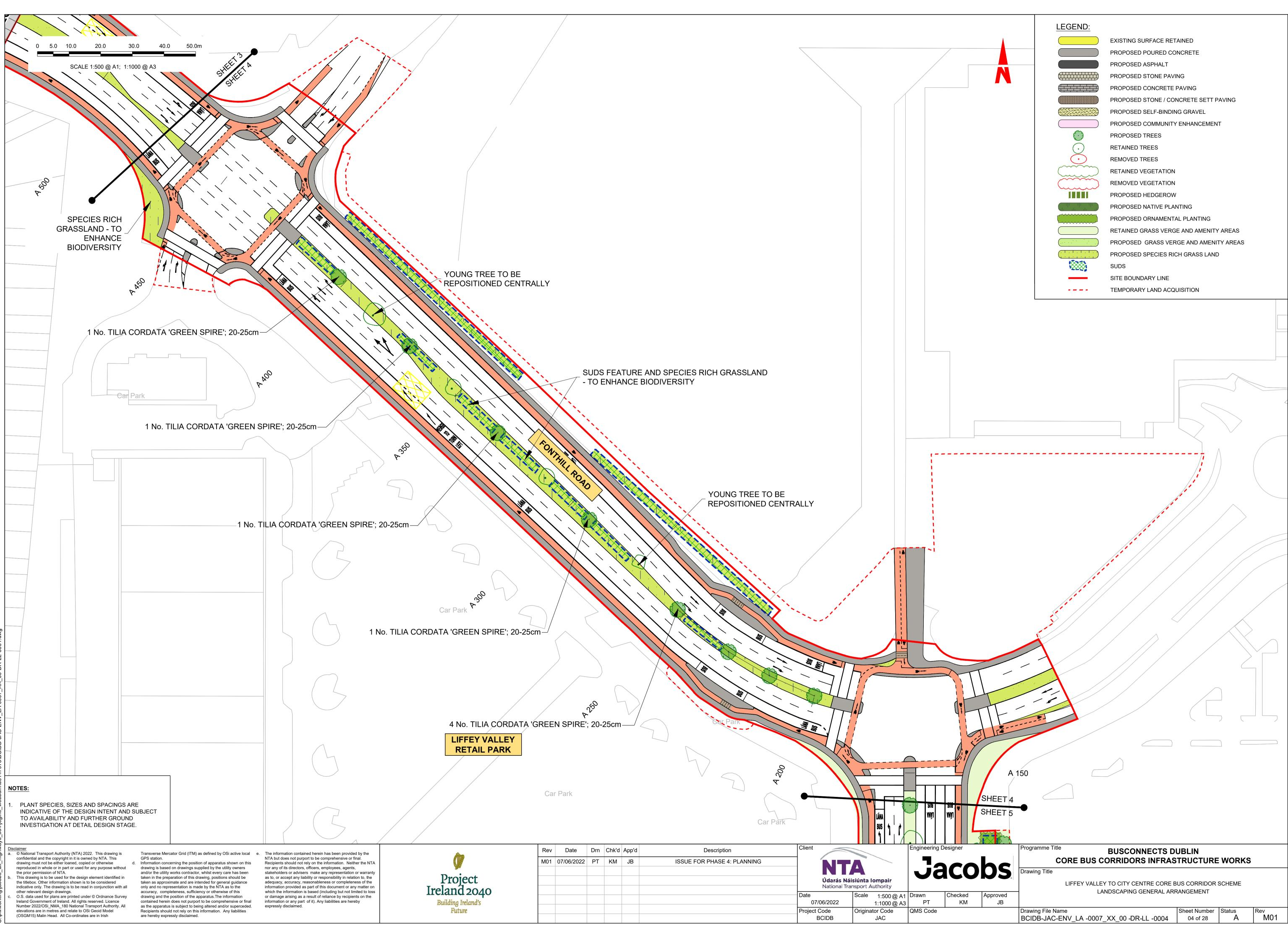
LIFFEY VALLEY TO CITY CENTRE CORE BUS CORRIDOR SCHEME. LANDSCAPING GENERAL ARRANGEMENT. COVER SH LIFFEY VALLEY TO CITY CENTRE CORE BUS CORRIDOR SCHEME. LANDSCAPING GENERAL ARRANGEMENT. KEY PLAN LIFFEY VALLEY TO CITY CENTRE CORE BUS CORRIDOR SCHEME. LANDSCAPING GENERAL ARRANGEMENT

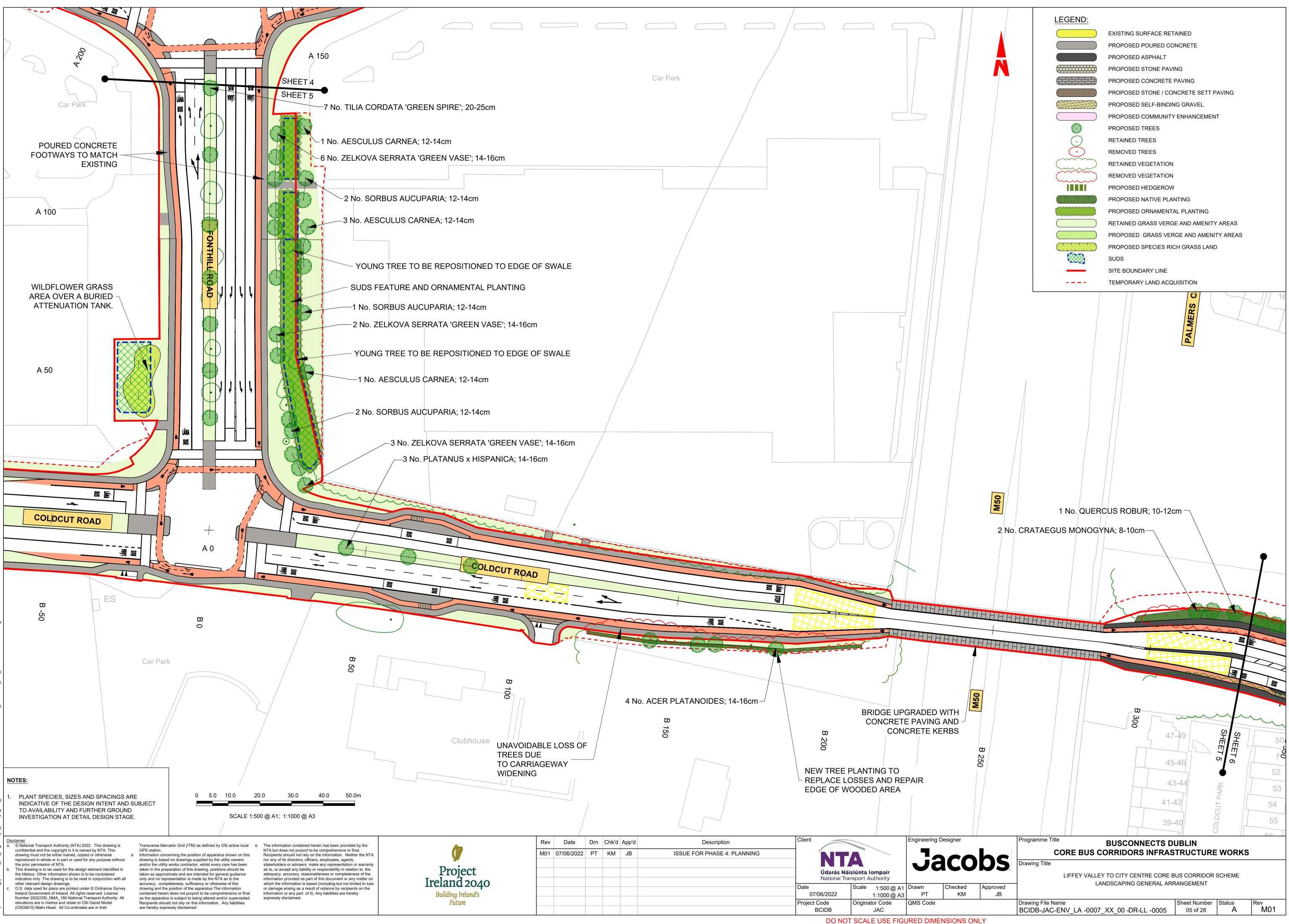
	Rev	Date	Drn	Chk'd	App'd	Description	Client		Engineering D	esigner	
.0	M01	07/06/2022	PT	KM	JB	ISSUE FOR PHASE 4: PLANNING	NT		Ja	CO	h
							Údarás Náisiúnta Iompair National Transport Authority		Jacob		
							Date 07/06/2022	Scale NTS@A1 NTS@A3	-	Checked KM	Appr
							Project Code BCIDB	Originator Code JAC	QMS Code	•	
							DO NO	T SCALE USE FIG	JRED DIME	NSIONS ON	LY

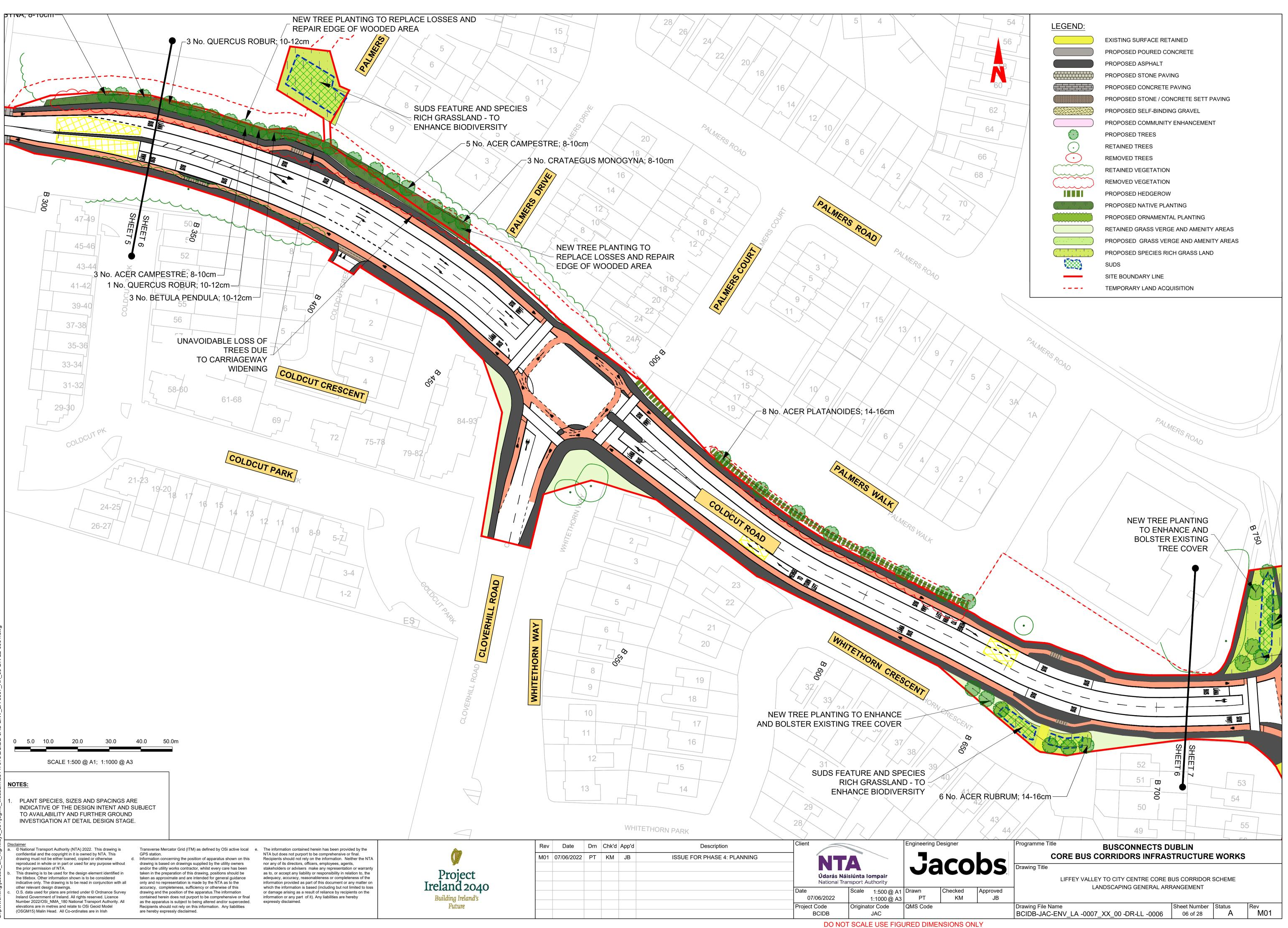
_	
obs	
UN3	
A CONTRACTOR	
Lise Constants Constants Constants	
Alf a Hule	
DRKS	
30 31	
EET	
0	
RG	
E C	
S C	
HA	
HANNE	
P	
SI	
Programme Title	BUSCONNECTS DUBLIN DRE BUS CORRIDORS INFRASTRUCTURE WORKS
bs CC Drawing Title	LIFFEY VALLEY TO CITY CENTRE SCHEME
Approved JB	LIFFEY VALLEY TO CITY CENTRE SCHEME LANDSCAPING GENERAL ARRANGEMENT COVER SHEET
Drawing File Name	e Sheet Number Status Rev

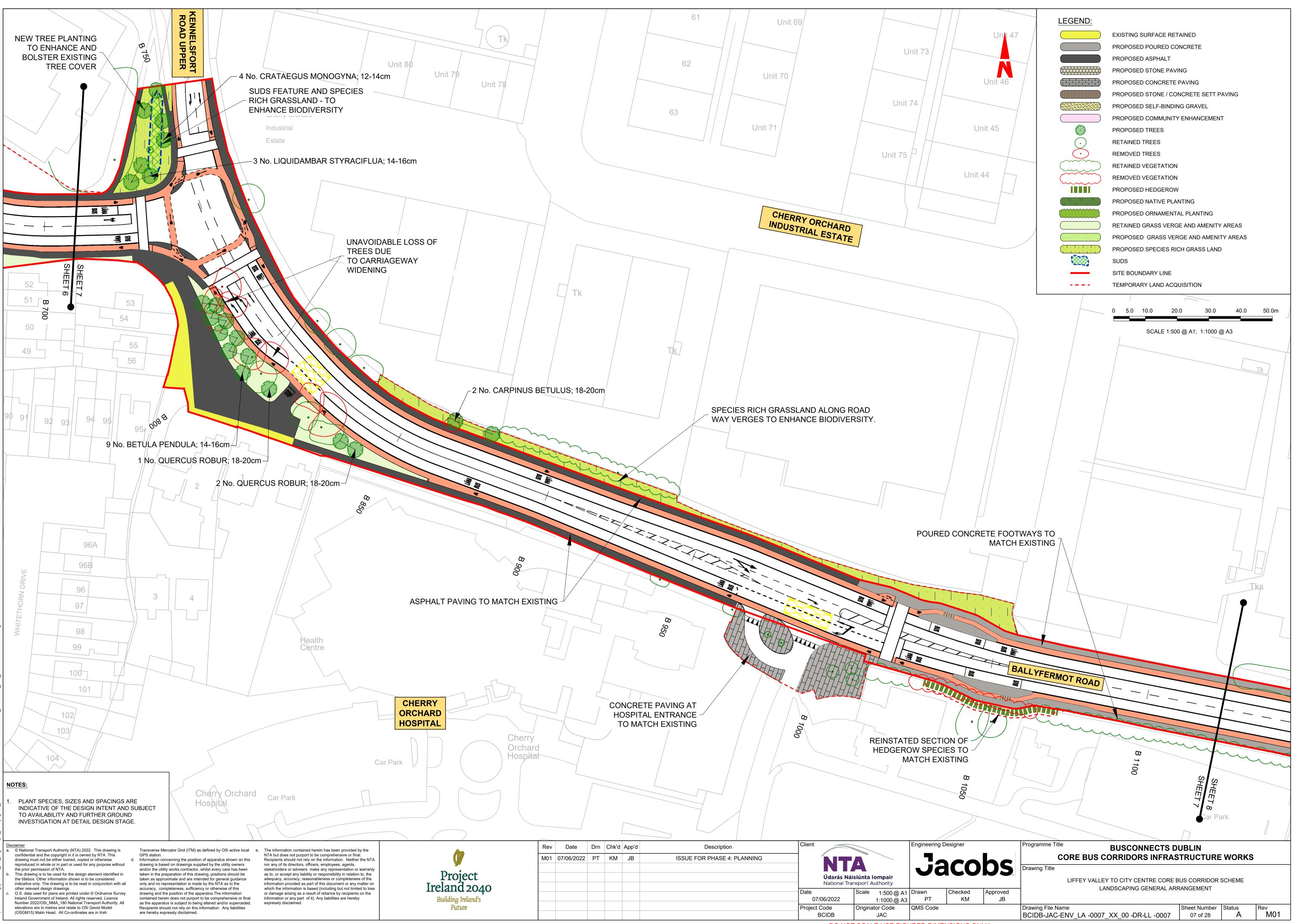


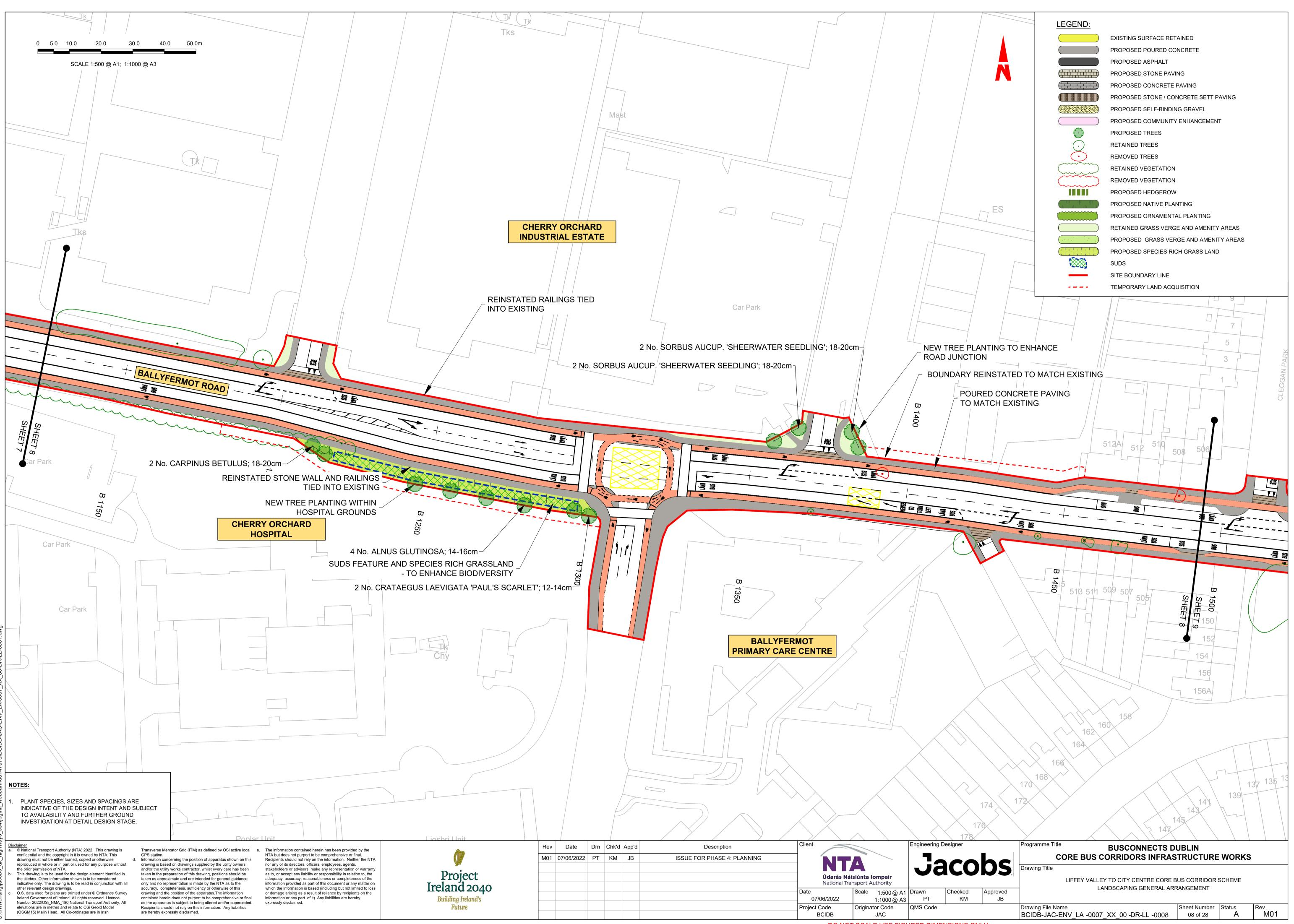


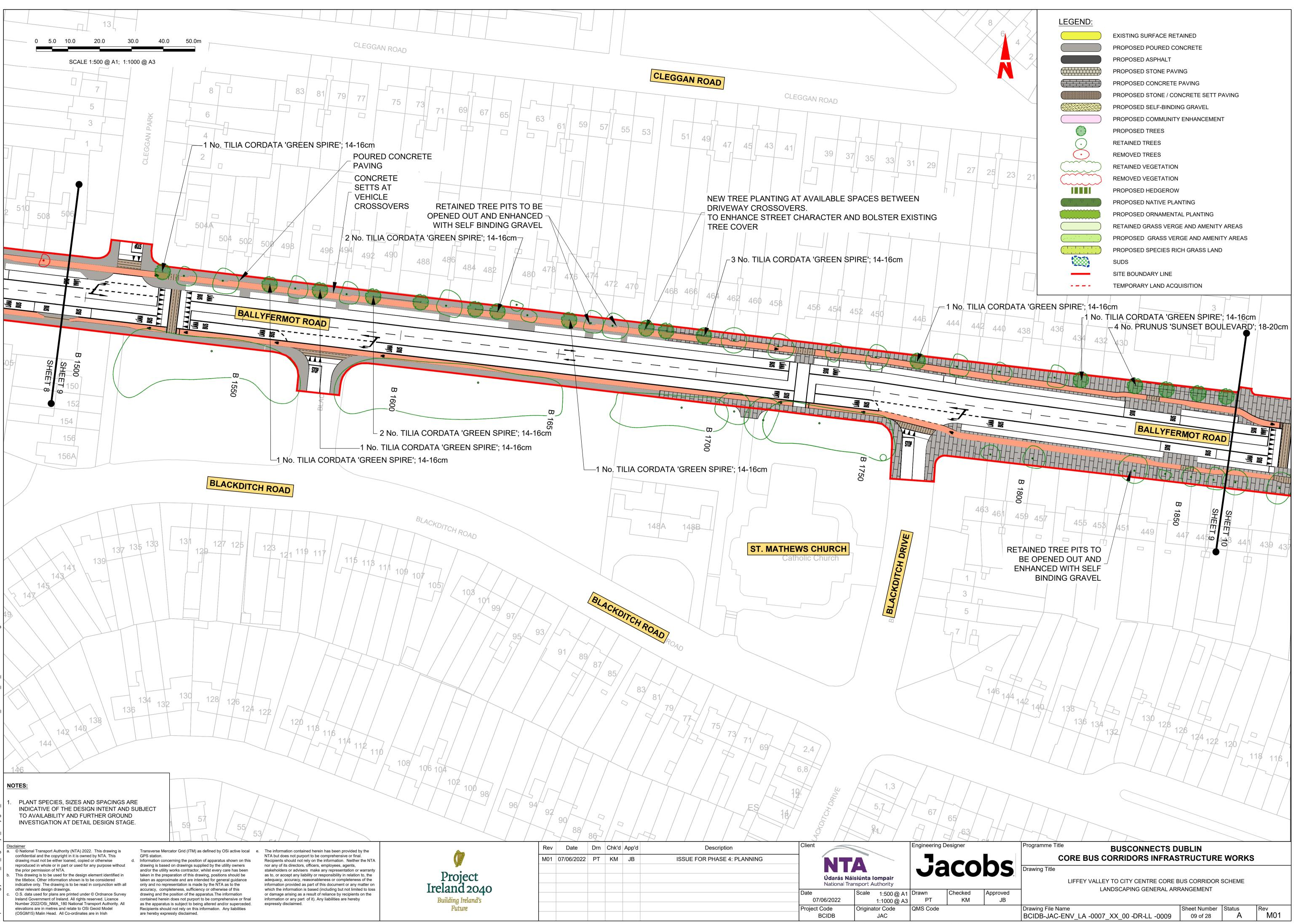


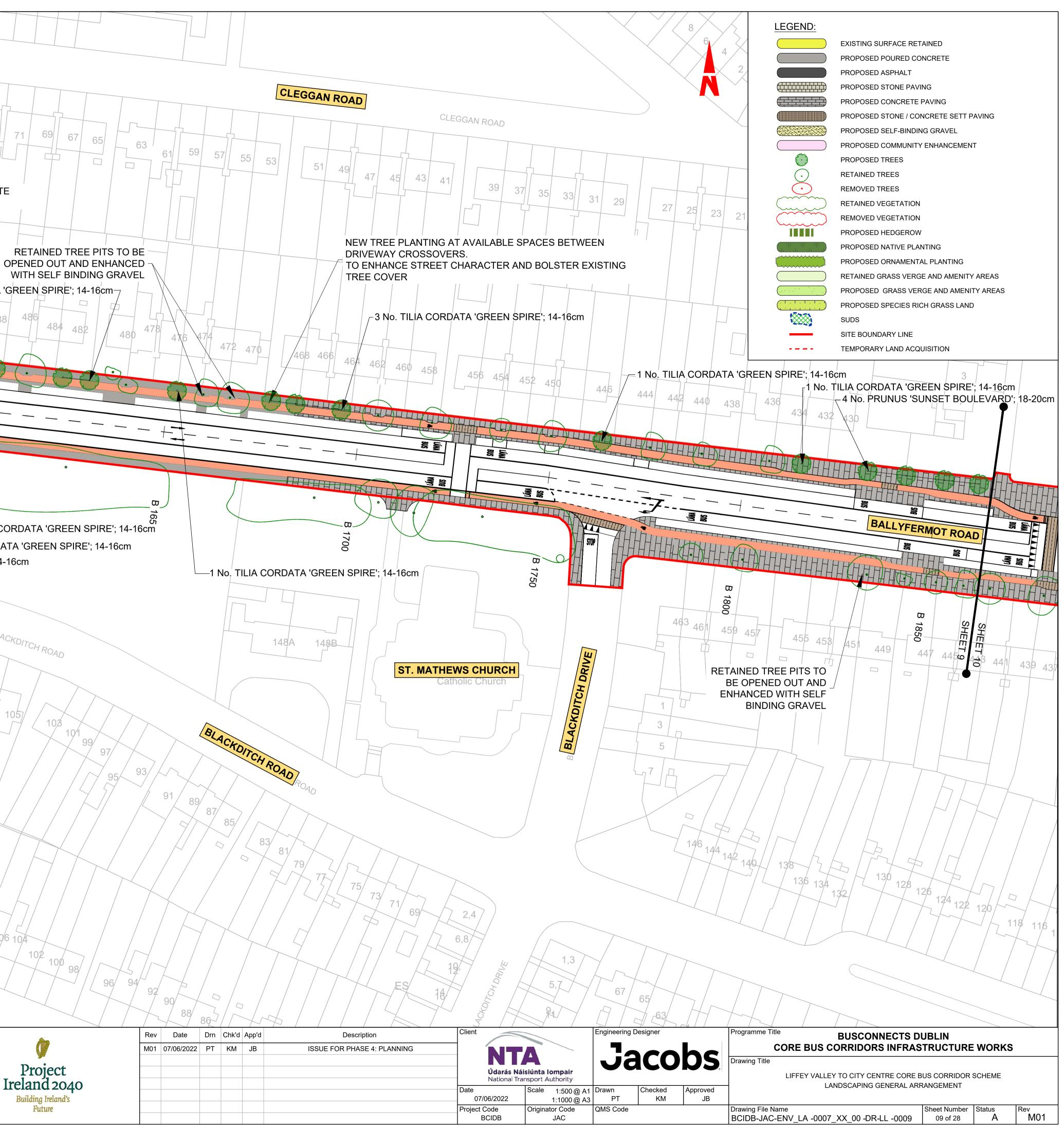




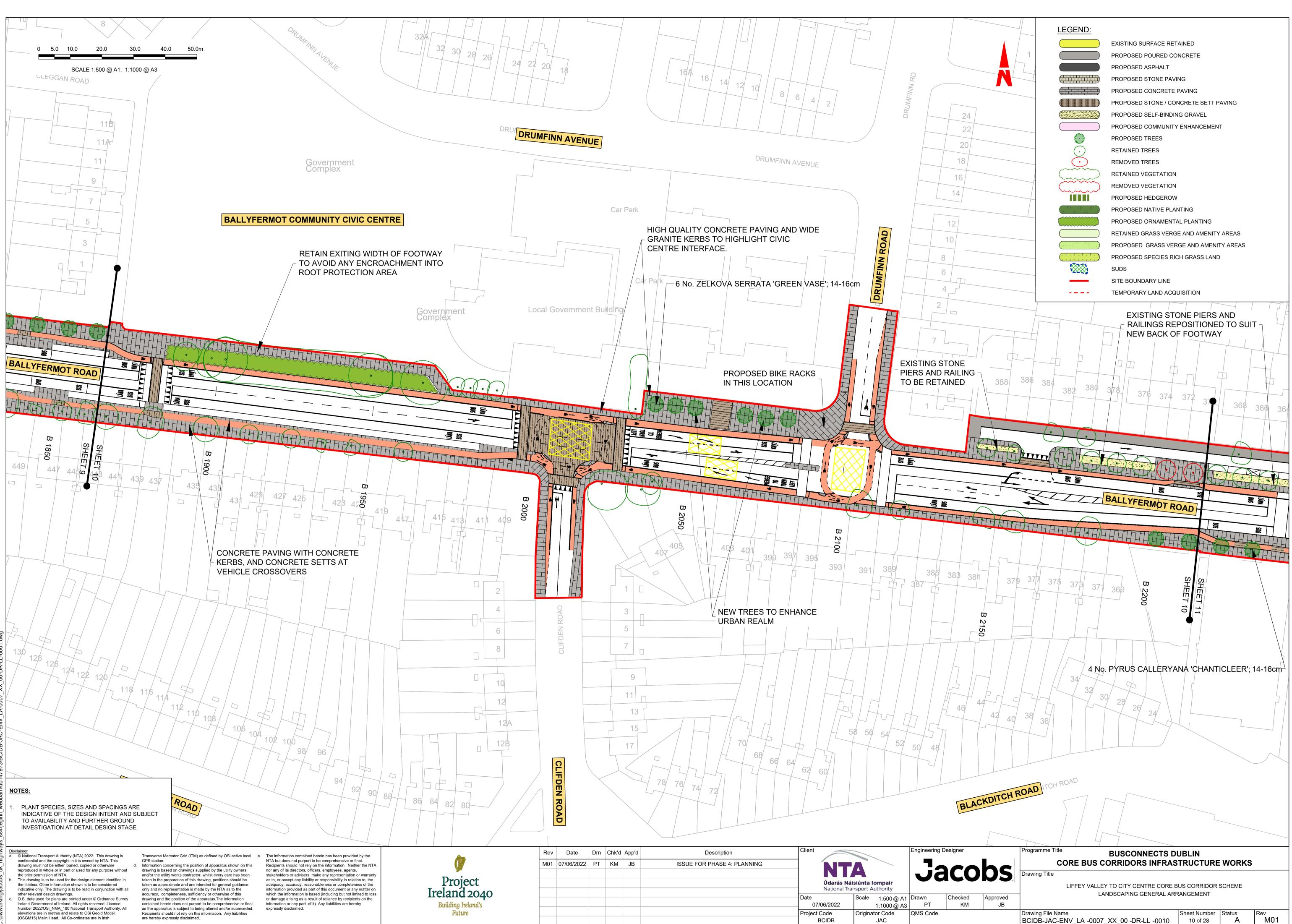




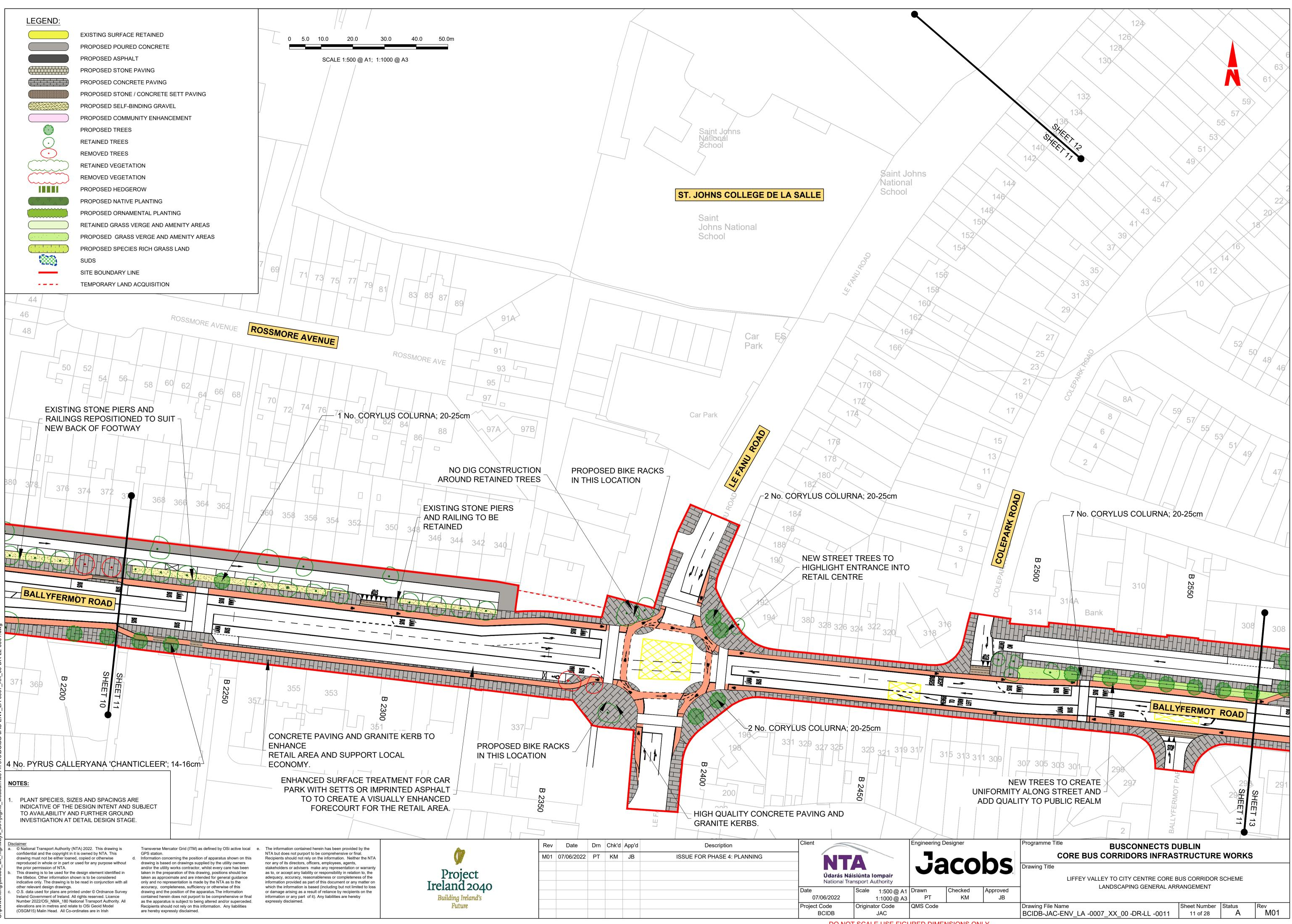


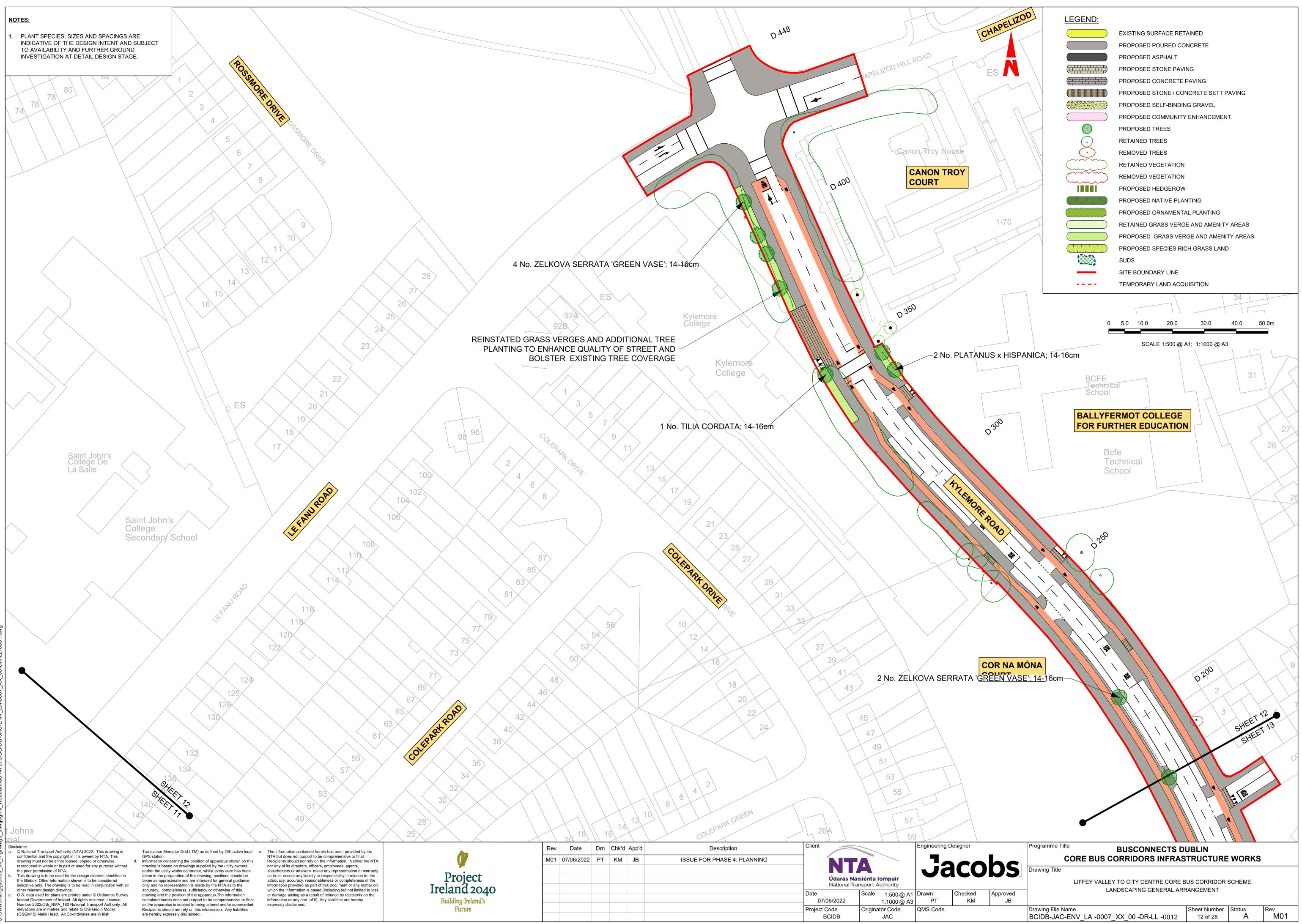


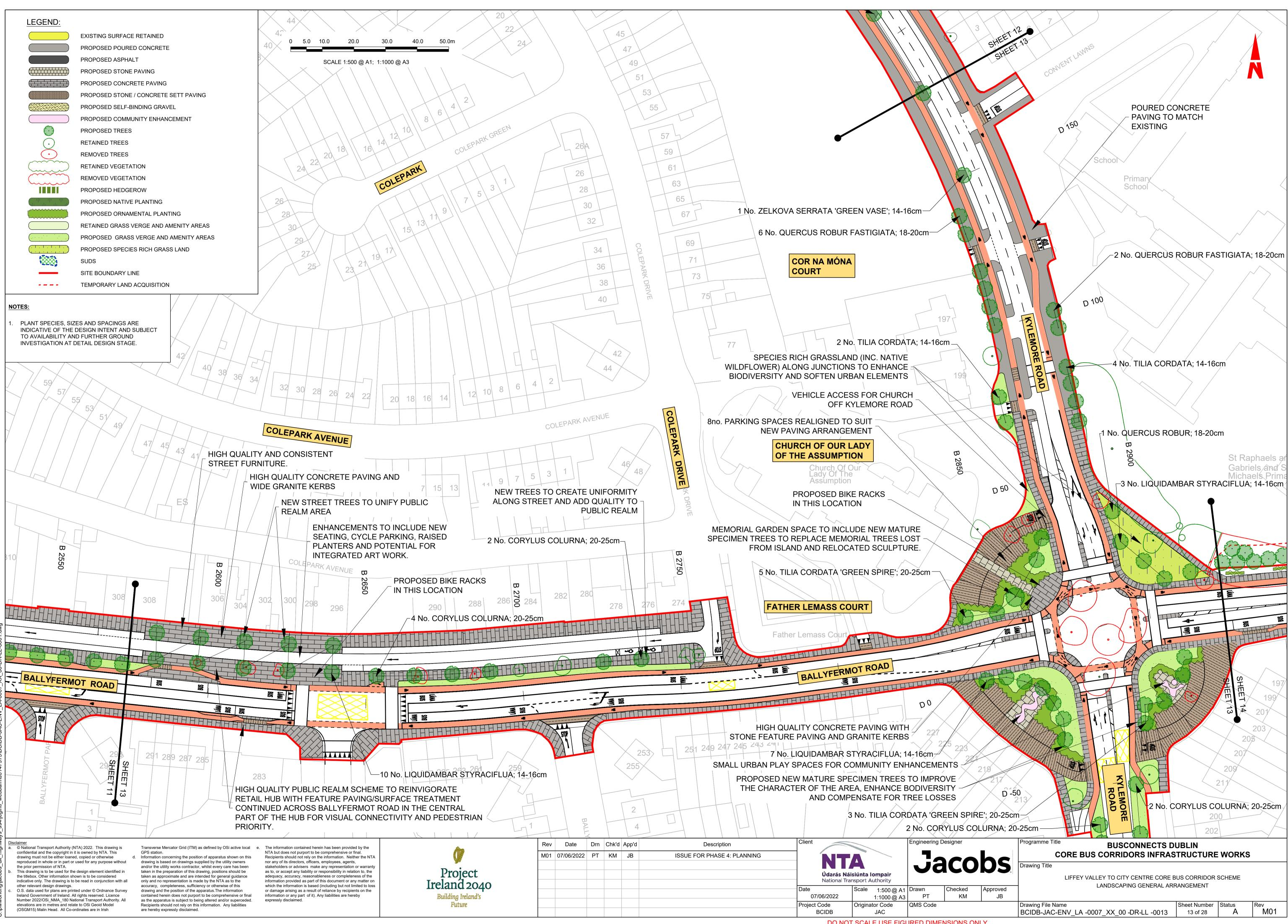
DO NOT	SCALE USE FIGU	JRED DIMENSIONS ON

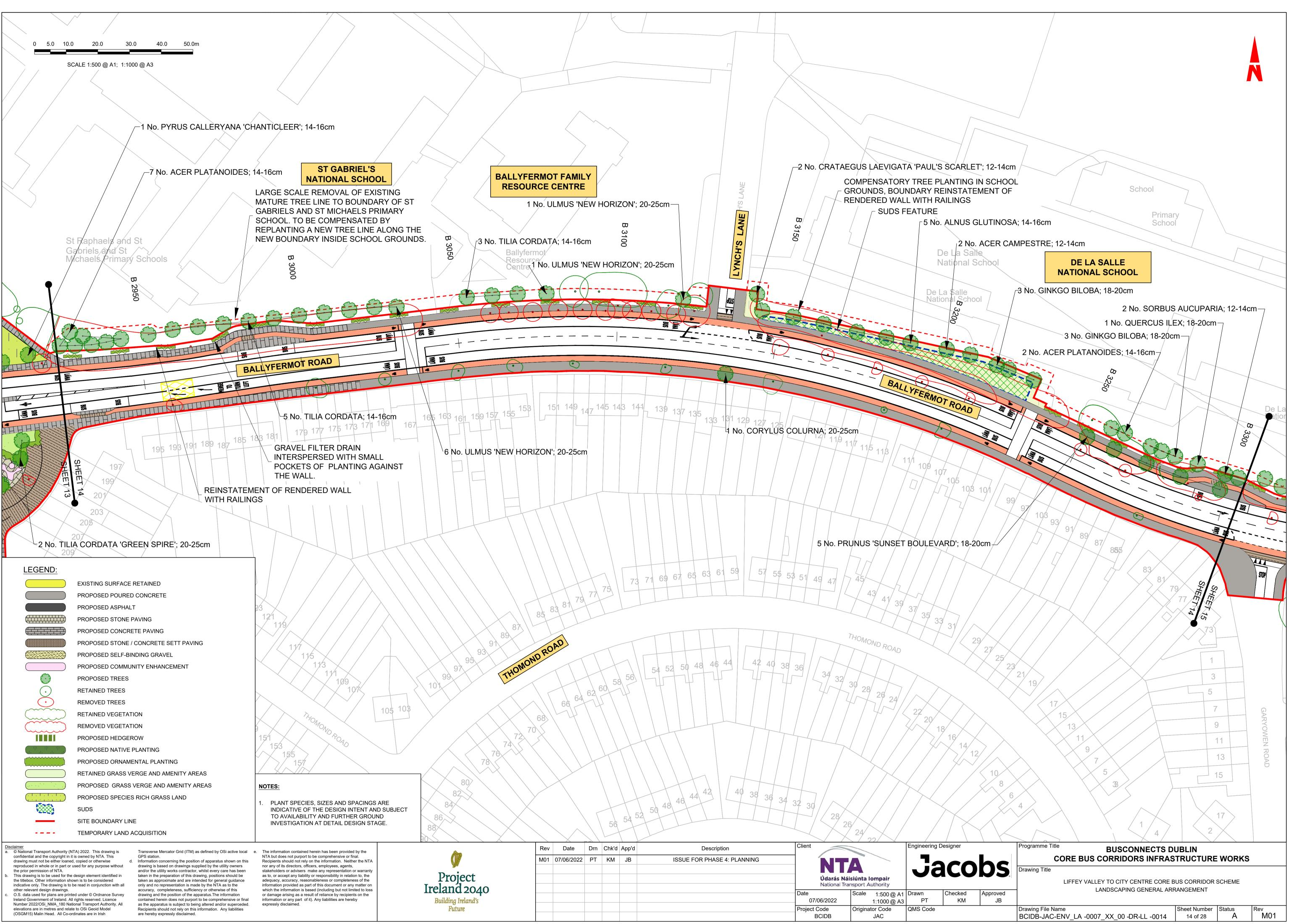


	Rev	Date	Drn	Chk'd	App'd	Description	Client		Engineering D	esigner
	M01	07/06/2022	PT	KM	JB	ISSUE FOR PHASE 4: PLANNING	Ń.			
40								Váisiúnta Iompair Transport Authority	Ja	
40							Date 07/06/2022	Scale 1:500 @ A1 1:1000 @ A3	Drawn PT	Checked KM
							Project Code BCIDB	Originator Code JAC	QMS Code	



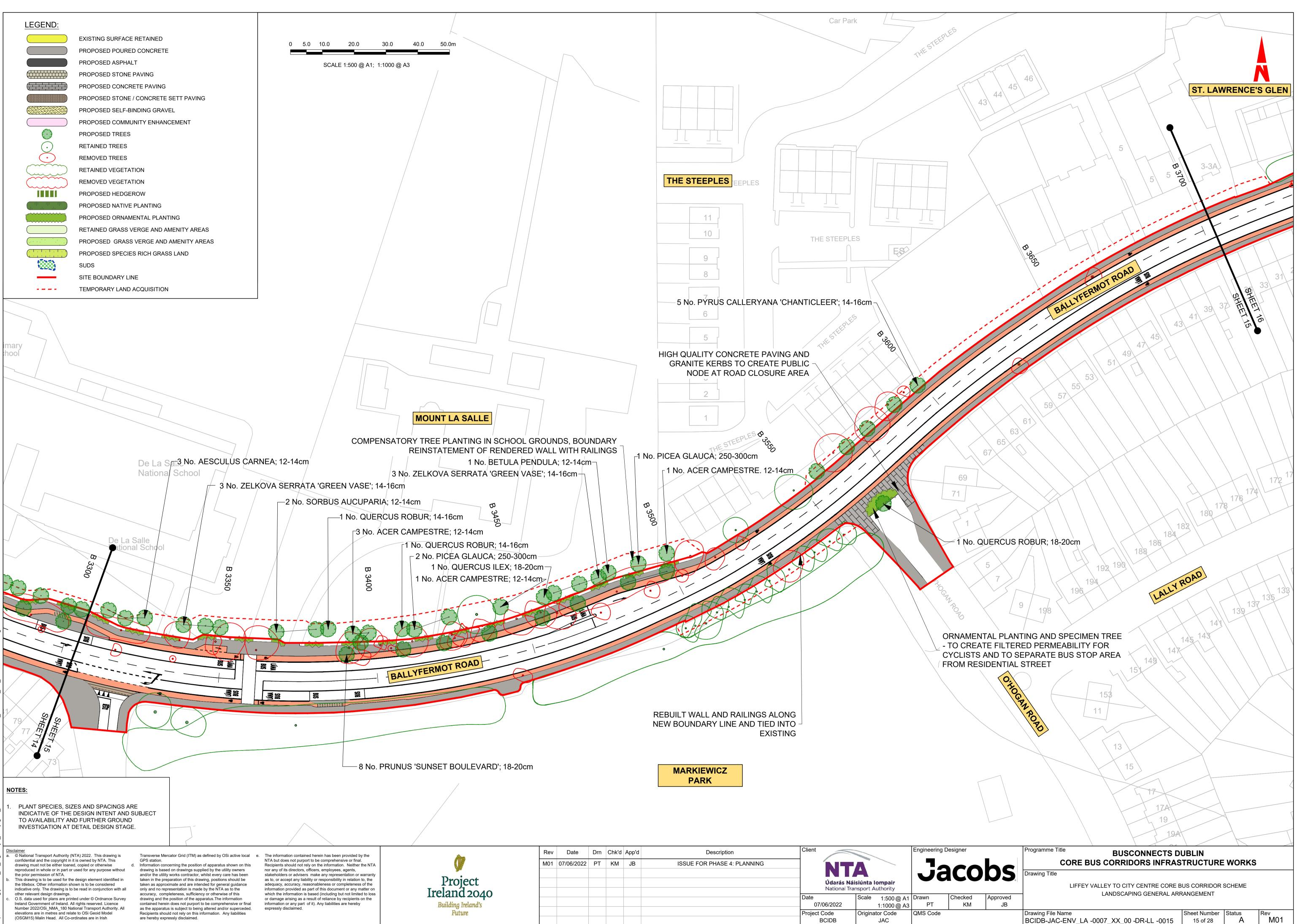




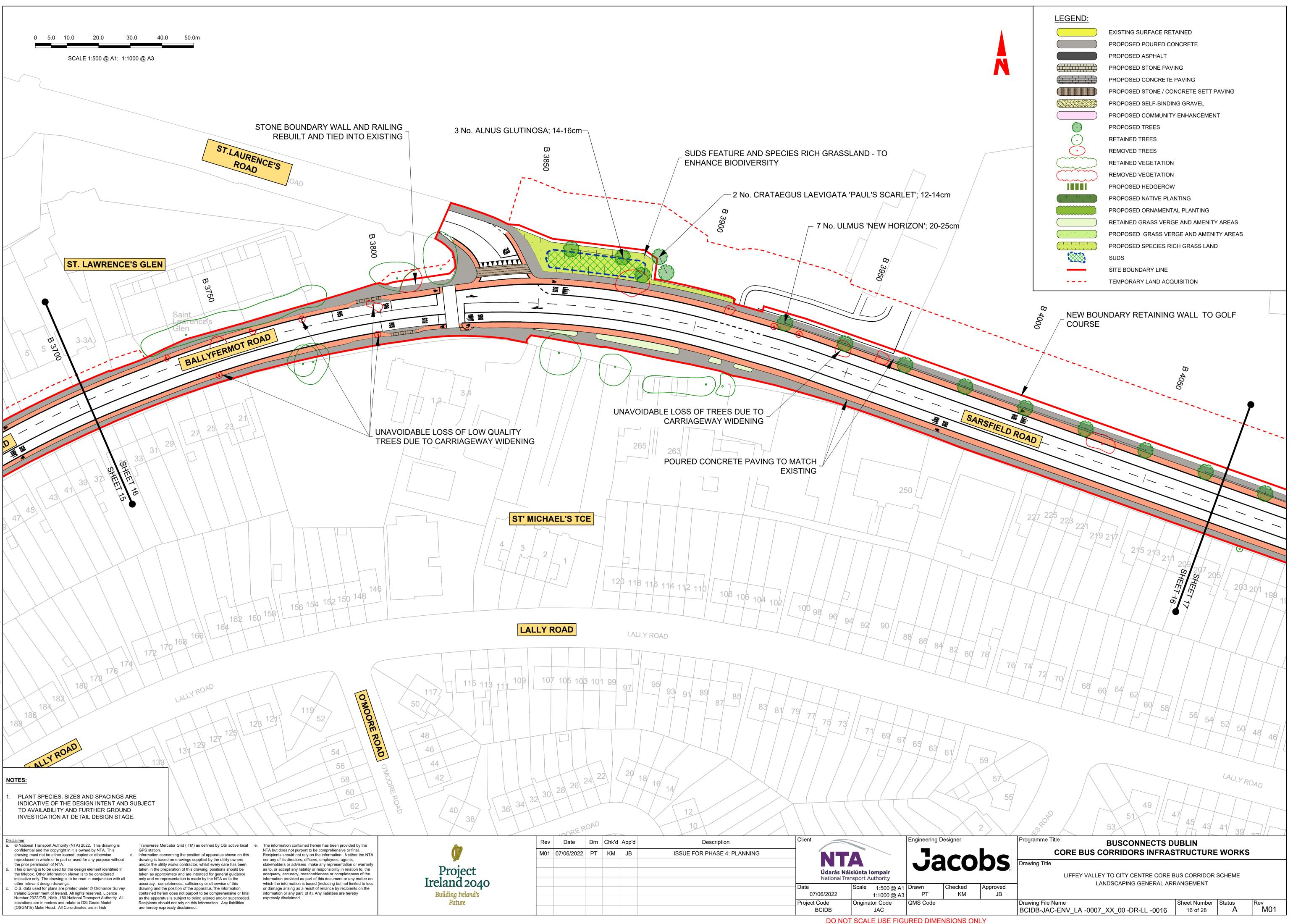


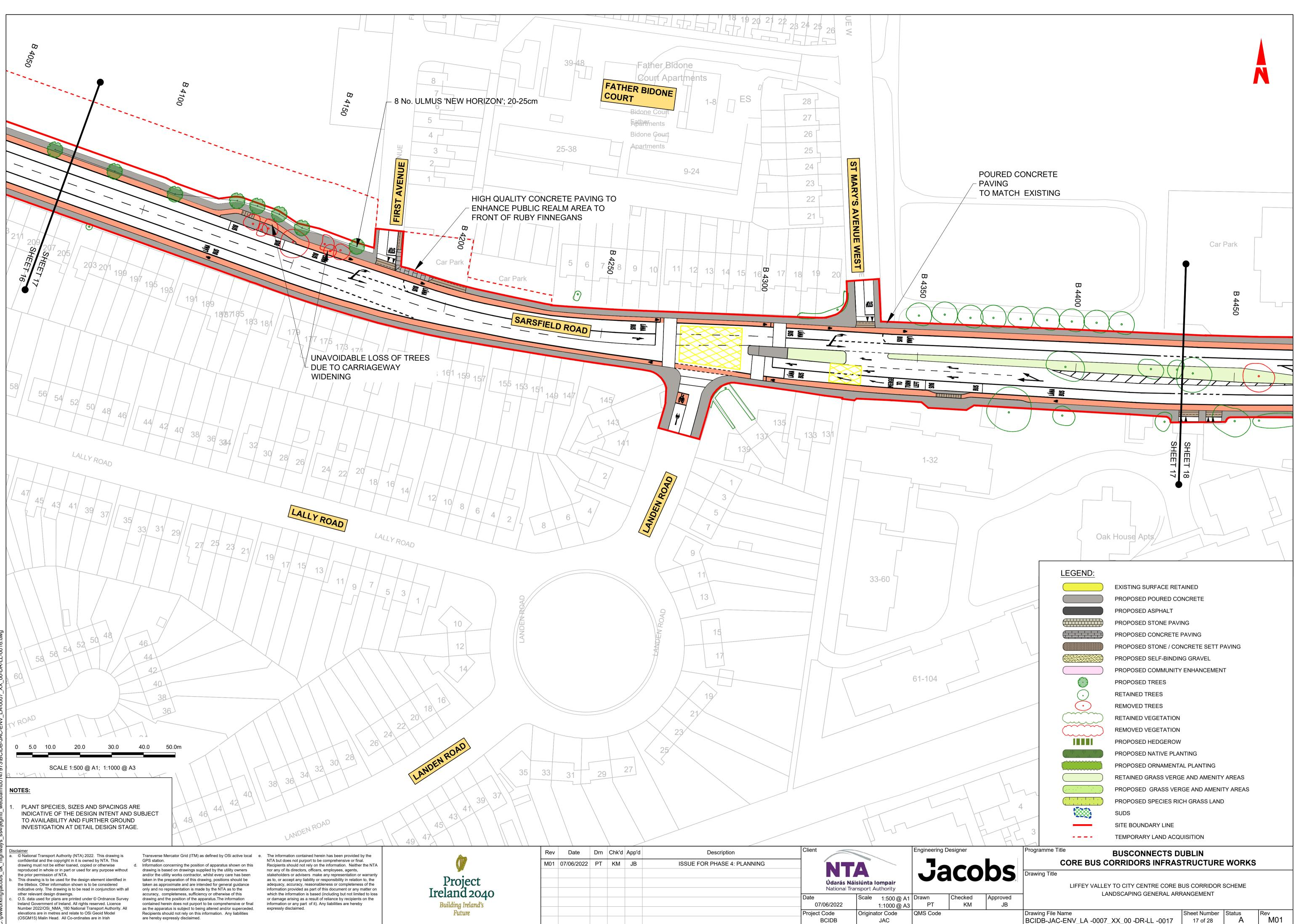
t	
040	
d's	

07/06/2022	1:1000@A3	PT	KM	
oject Code BCIDB	Originator Code JAC	QMS Code		
DO NOT	SCALE USE FIGU		ISIONS ONL	Y



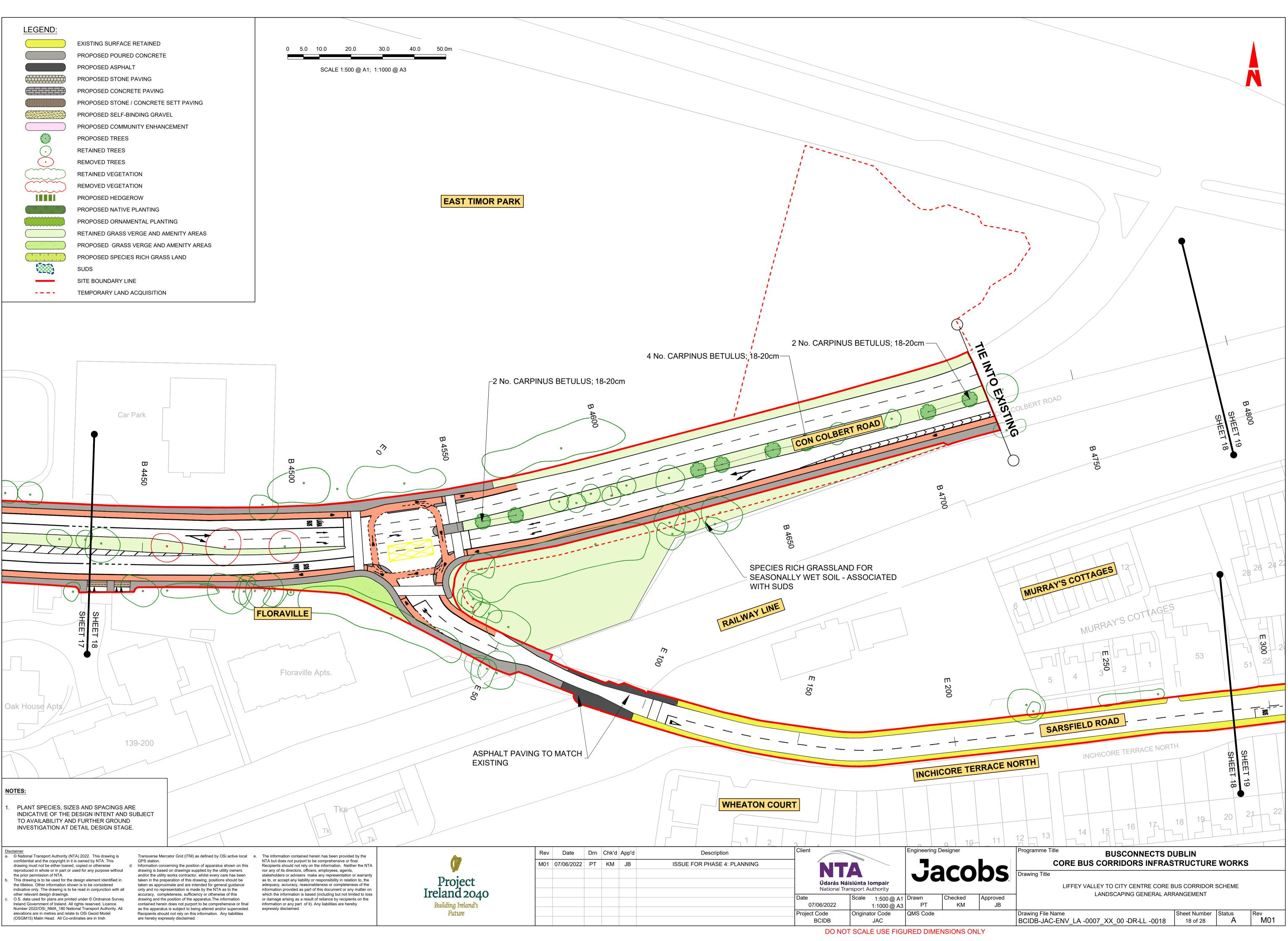
	Rev	Date	Drn	Chk'd	App'd	Description	Client		Engineering D	lesigner
	M01	07/06/2022	PT	KM	JB	ISSUE FOR PHASE 4: PLANNING			- ٦	
6								A	Jd	CO
								áisiúnta Iompair ansport Authority		
040							Date	Scale 1:500@A1	Drawn	Checked
d's							07/06/2022	1:1000 @ A3		KM
							Project Code	Originator Code	QMS Code	
							BCIDB	JAC		

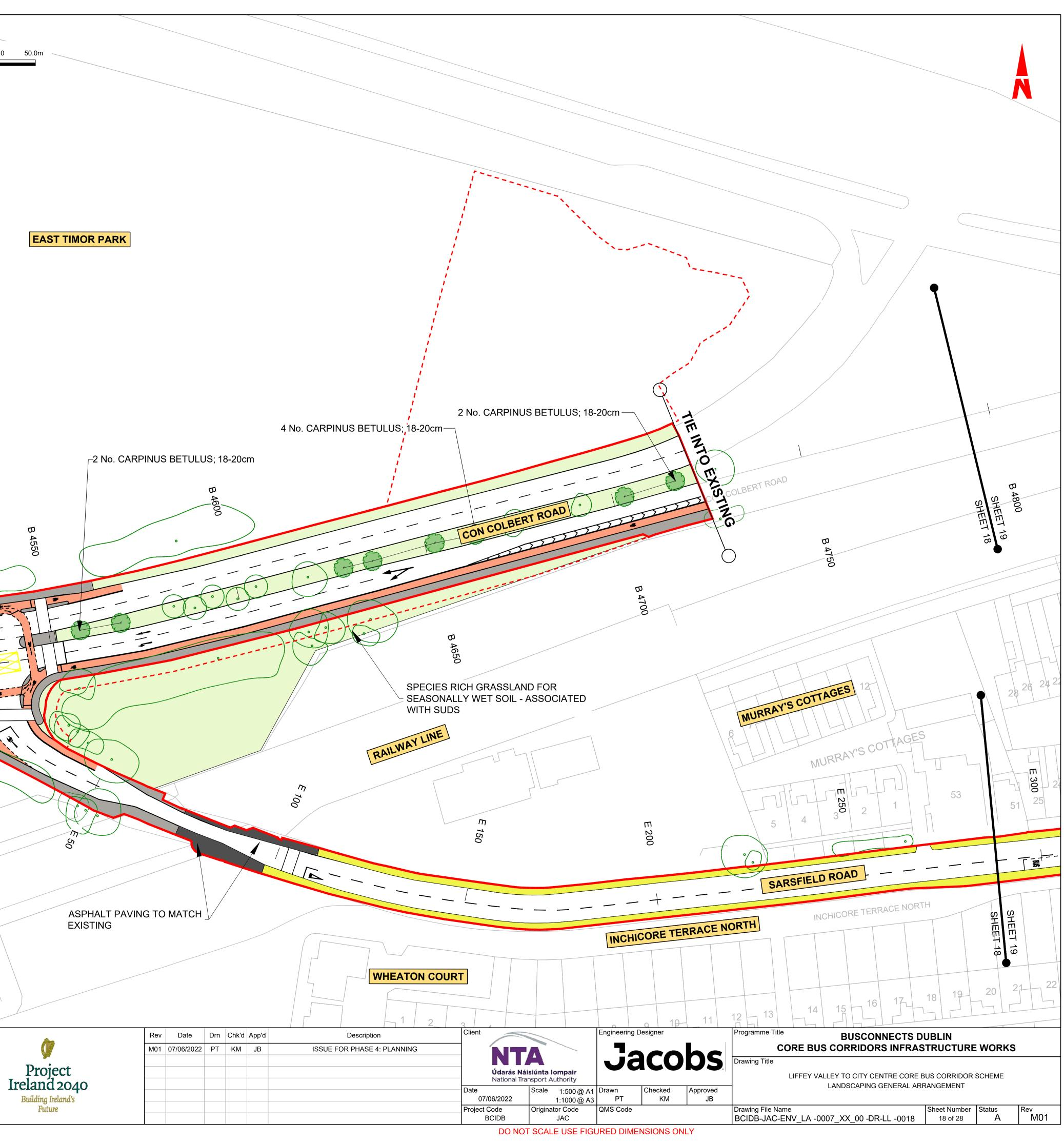


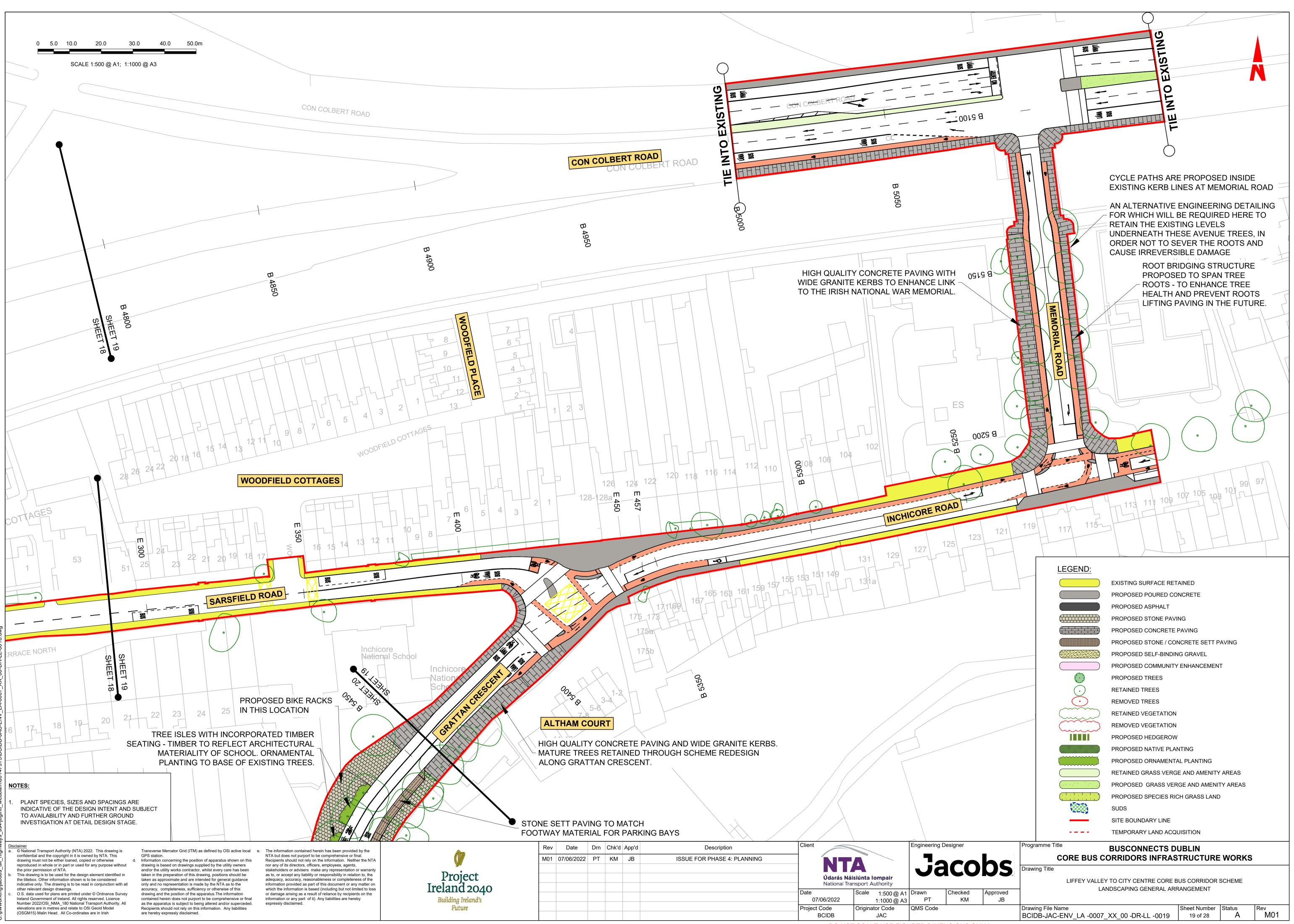


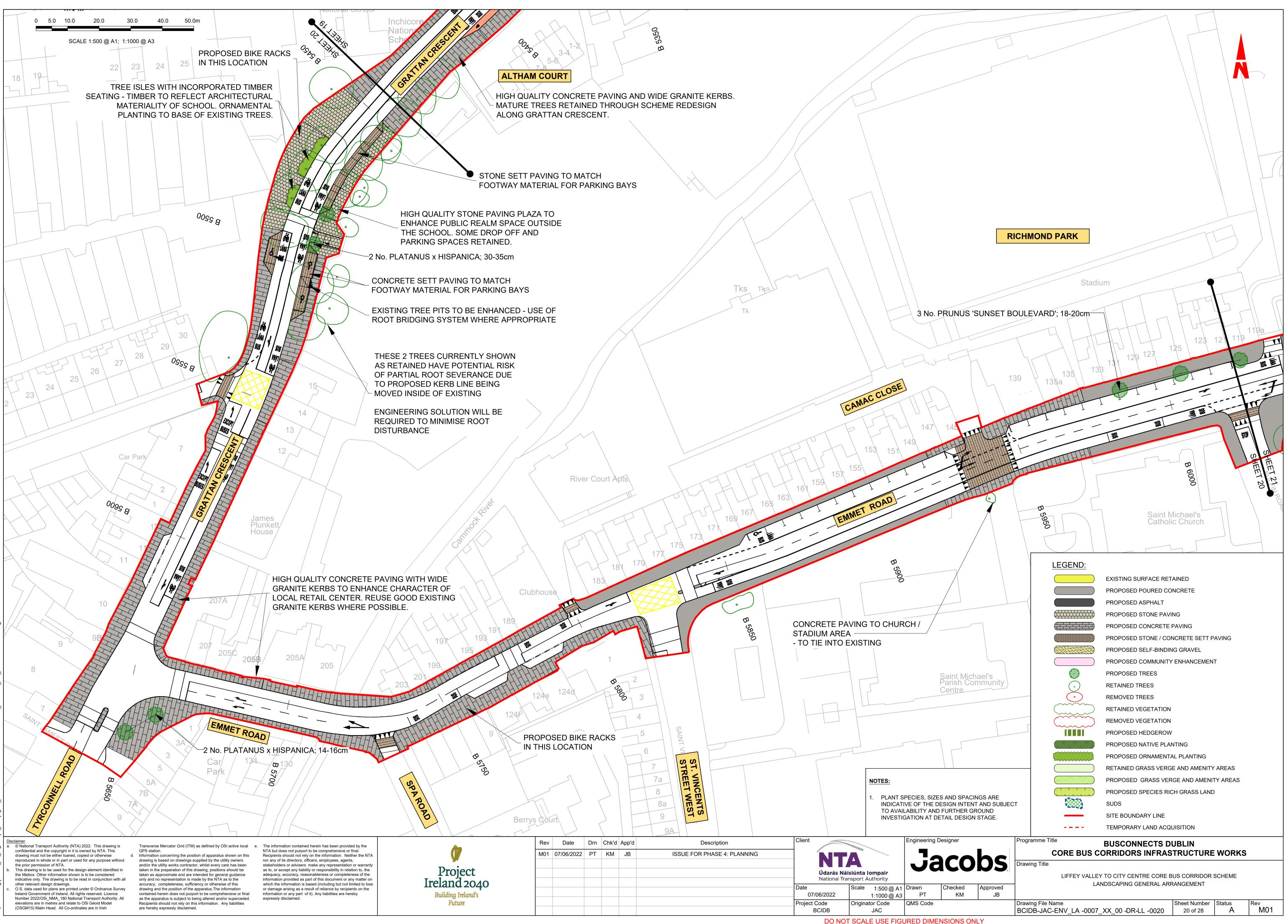
DO NOT	SCALE USE FIG	URED DIMENSIONS ON

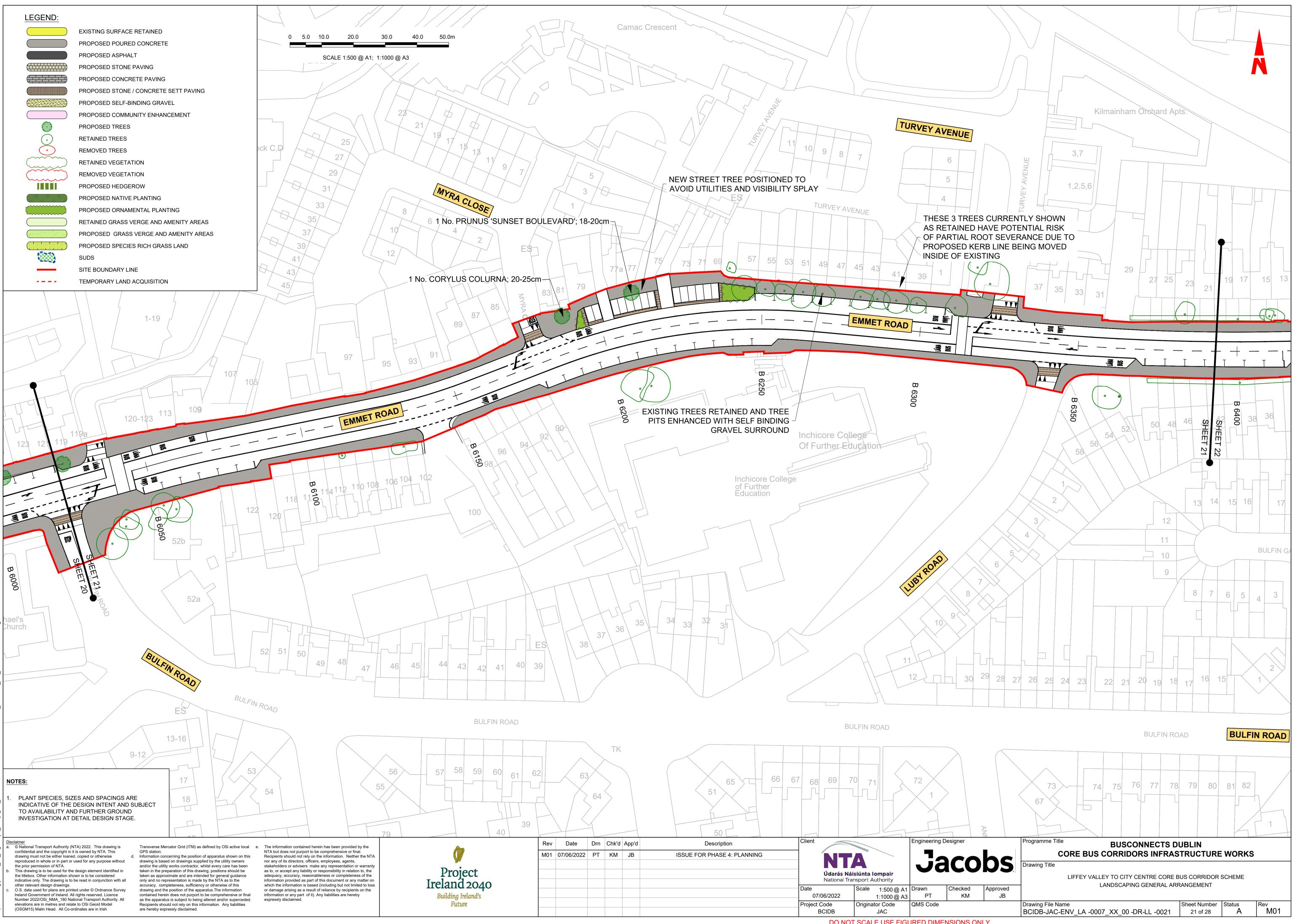




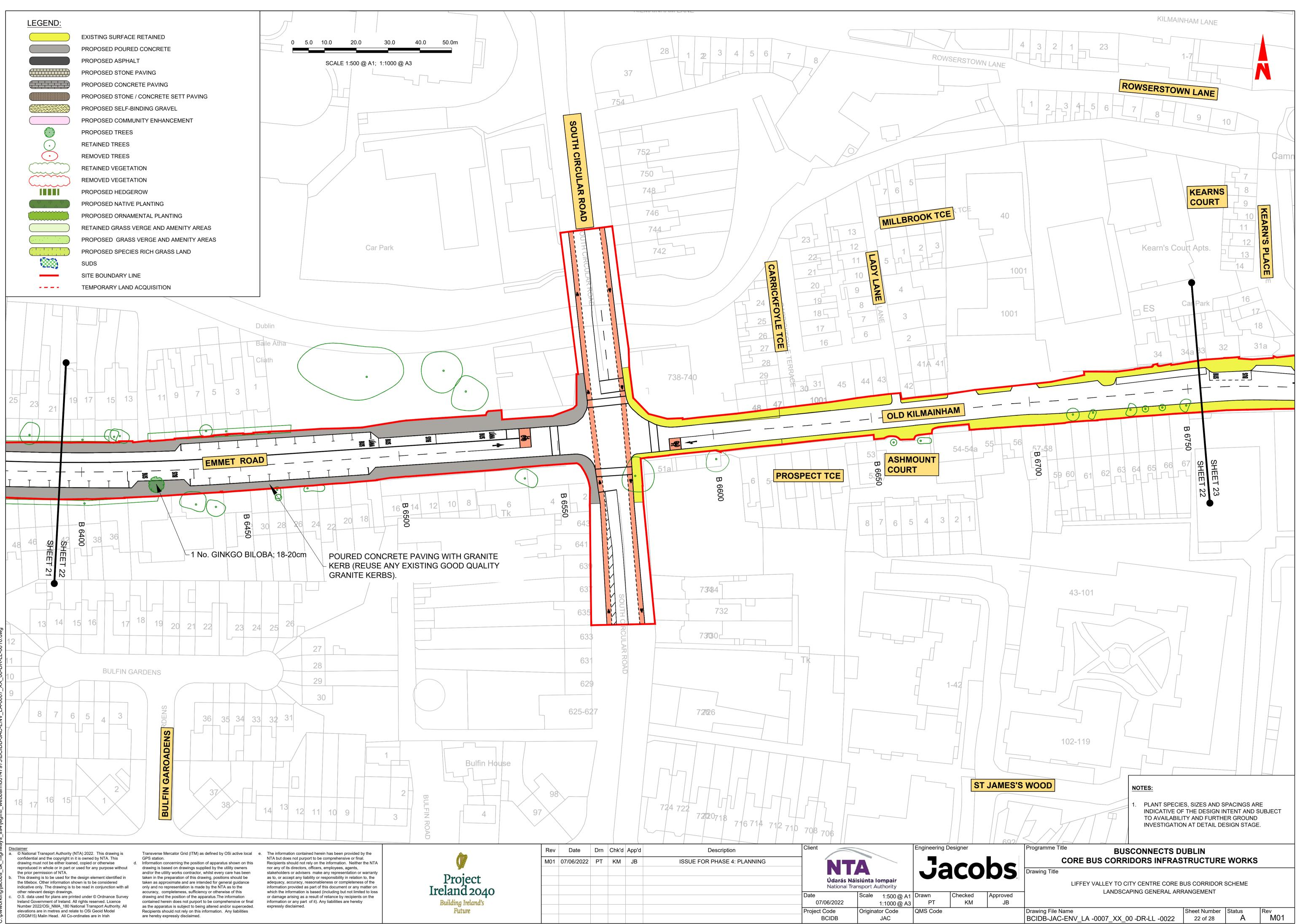


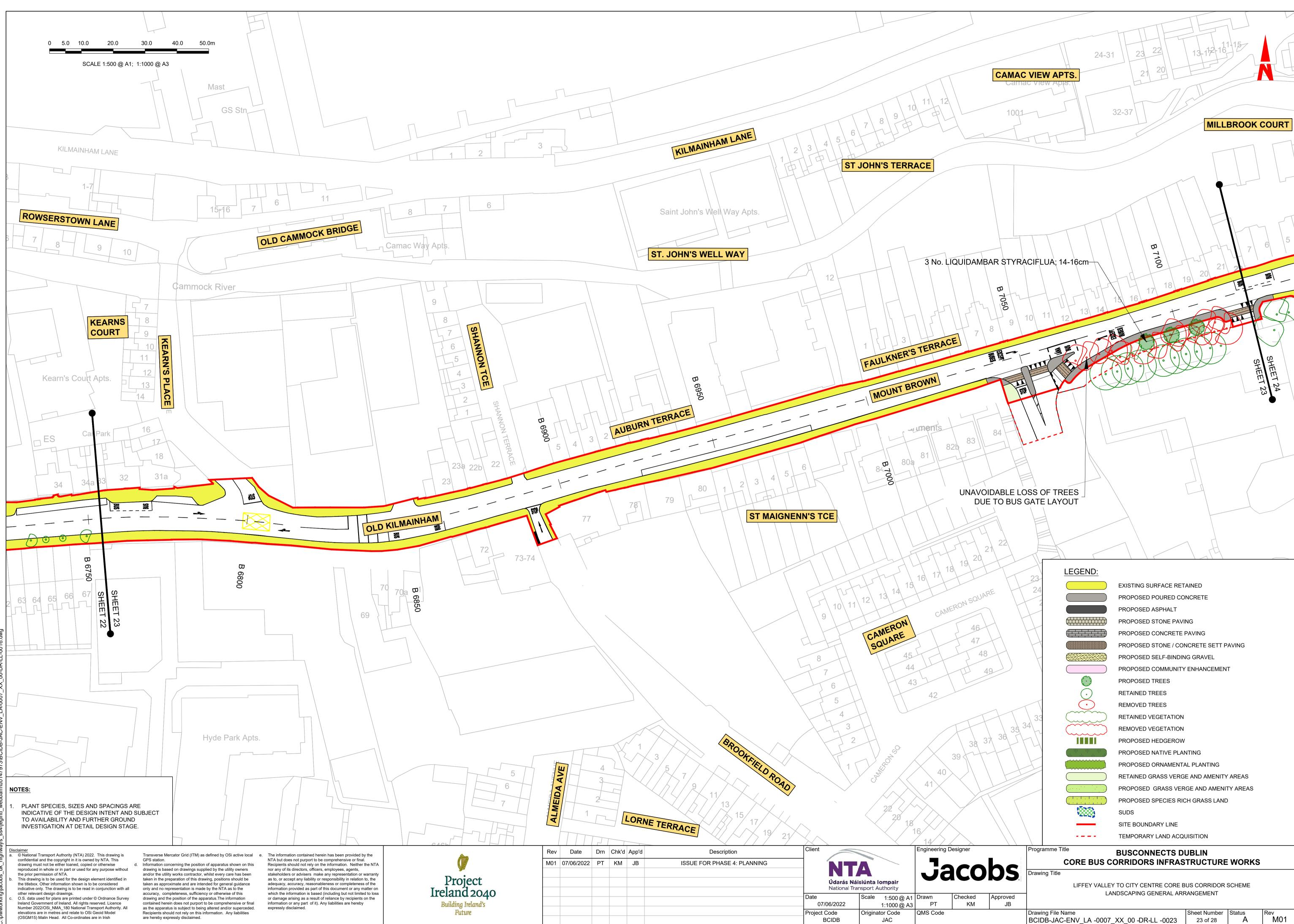






DO NOT SCALE USE FIGURED DIMENSIONS ONLY





826	
UNAVOIDABLE LO DUE TO BUS (
21 22	
18 19 29	LEGEND:
	23 24
AMERON SQUARE	
AMERO	F
46	
47	
48	F
49	F
	F
	X 33 F
35 3	4 F
38 37 30	F F
39	F
40	F
	F
	F
ring Designer	Programme Title B
acobs	CORE BUS COR
acups	Drawing Title LIFFEY VALLEY T
Checked Approved	LAND
de KM JB	Drawing File Name
IMENSIONS ONLY	BCIDB-JAC-ENV_LA -0007_X

EXISTING SURFACE RETAINED	
PROPOSED POURED CONCRETE	
PROPOSED ASPHALT	
PROPOSED STONE PAVING	
PROPOSED CONCRETE PAVING	
PROPOSED STONE / CONCRETE SETT PAVING	
PROPOSED SELF-BINDING GRAVEL	
PROPOSED COMMUNITY ENHANCEMENT	
PROPOSED TREES	
RETAINED TREES	
REMOVED TREES	
RETAINED VEGETATION	
REMOVED VEGETATION	
PROPOSED HEDGEROW	
PROPOSED NATIVE PLANTING	
PROPOSED ORNAMENTAL PLANTING	
RETAINED GRASS VERGE AND AMENITY AREAS	
PROPOSED GRASS VERGE AND AMENITY AREAS	
PROPOSED SPECIES RICH GRASS LAND	
SUDS	
SITE BOUNDARY LINE	
TEMPORARY LAND ACQUISITION	

